

Coronavirus Disease 2019 (COVID-19)

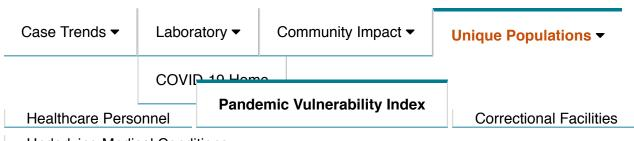
CDC COVID Data Tracker

Maps, charts, and data provided by the CDC



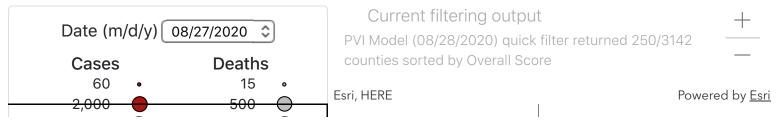
The CDC COVID-19 Data Tracker has a new look and location to make the data easier to find and use. All previous data remains and will be updated on the same schedule. Please update bookmarks and links.

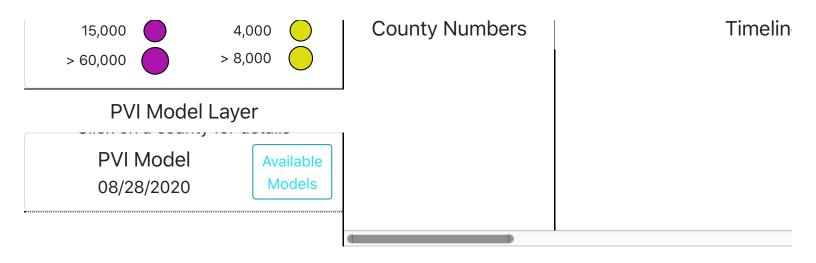
Also, as of 8/27, the Tracker includes correctional facility information, NIH Vulnerability Index data, and upgraded testing information.



United States COVID-19 Pandemic Vulnerability Index by County

Covid-19 Layers





This dashboard is based on the National Institute of Environmental Health Sciences' (NIEHS) COVID-19 Pandemic Vulnerability Index (PVI), an interactive mapping application visualizing risk profiles of vulnerability to COVID-19 epidemics for the 3,142 counties in the U.S. Details on variable inclusion and methodology on PVI construction can be found at

https://www.niehs.nih.gov/research/programs/coronavirus/covid19pvi/details/. Data can be downloaded at https://github.com/COVID19PVI/data.

View and Download COVID-19 Case Surveillance Public Use Data

HAVE QUESTIONS?	CDC INFORMATION	Privacy	CONNECT WITH CDC
Visit CDC-INFO	About CDC	FOIA	× 1 × 6
■ Call 800-232-4636	Jobs	No Fear Act	
	Funding	OIG	y
Q Email CDC-INFO	Policies	Nondiscrimination	a b a
Open 24/7	File Viewers & Players	Accessibility	Q
U.S. Department of Health & Human Services		USA.gov	CDC Website Exit
		<u> </u>	Disclaimer 🗐