

Coronavirus Disease 2019 (COVID-19)

Cases in the U.S.

Last updated on May 14, 2020

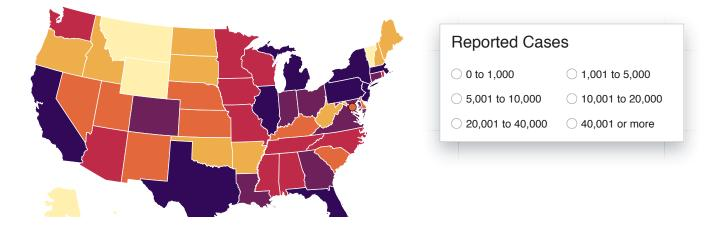
TOTAL CASES 1,384,930 20,869 New Cases* TOTAL DEATHS 83,947



Cases & Deaths by State

28 states report more than 10,000 cases of COVID-19.

This map shows COVID-19 cases and deaths reported by U.S. states, the District of Columbia, and other U.S.-affiliated jurisdictions. Hover over the map to see the number of cases and deaths reported in each jurisdiction. To go to a jurisdiction's health department website, click on the jurisdiction on the map.





T



Jurisdictions			
Jurisdiction	Cases	Deaths	Community Transmission
🔿 Alabama 🗹	10,936	451	Yes, widespread
○ <u>Alaska</u> ^[2]	383	10	Yes, defined area(s)
🔿 American Samoa 🗹	0	0	N/A
○ <u>Arizona</u> [™]	12,176	594	Yes, widespread
○ <u>Arkansas</u>	4,236	97	Yes, widespread
○ <u>California</u> ∠	71,141	2,934	Yes, widespread
◯ <u>Colorado</u> 🗹	20,401	1,059	Yes, widespread
○ <u>Connecticut</u> ∠	34,855	3,125	Yes, widespread
O Delaware	7,223	260	Yes, widespread
○ Washington D.C.	6,584	350	Undetermined
⊖ <u>Florida</u> 🗹	42,402	1,827	Yes, widespread
⊖ <u>Georgia</u> 🗹	35,335	1,505	Yes, widespread
◯ <u>Guam</u> 🗹	151	5	Yes, widespread
🔿 <u>Hawaii</u> 🗹	587	17	Yes, defined area(s)
◯ <u>Idaho</u> 🗹	2,324	69	Yes, widespread
⊖ <u>Illinois</u> 🗹	84,698	3,792	Yes, widespread
🔿 Indiana 🗹	25,473	1,619	Undetermined
⊖ <u>Iowa</u> 🗹	13,289	306	Yes, widespread
⊖ <u>Kansas</u> 🗹	7,468	164	Yes, defined area(s)
○ Kentucky ^I	7,080	326	Undetermined
🔿 <u>Louisiana</u> 🗹	32,728	2,381	Yes, widespread
⊖ <u>Maine</u> 🗹	1,515	66	Yes, widespread
O Marshall Islands	0	0	N/A
○ <u>Maryland</u> ∠	35,903	1,866	Yes, widespread
O Massachusetts	80,497	5,315	Yes, widespread
⊖ <u>Michigan</u> 🗹	48,391	4,714	Yes, widespread
○ <u>Micronesia</u>	0	0	N/A
○ <u>Minnesota</u>	12,917	638	Yes, widespread
⊖ <u>Mississippi</u> 🗹	10,483	480	Yes, widespread
⊖ <u>Missouri</u> 🗹	10,142	542	Yes, widespread
○ Montana [™]	462	16	Yes, defined area(s)
○ Nebraska ^I	9,075	107	Yes, widespread
O Nevada 🗹	6,405	342	Yes, widespread
○ New Hampshire IZ	3 299	150	Yes widespread

New_Jersey 141,560 9,702 Yes, widespread New_Maxico 5,364 231 Yes, widespread New_York 338,617 27,448 Yes, widespread North-Carolina 15,816 597 Yes, widespread North-Dakota 1,647 40 Yes, defined area(s) North-Dakota 19 2 Undetermined Ohio & 25,721 1,483 Yes, widespread Oxishoma 4,414 280 Yes, widespread Oxingon & 3,416 134 Yes, widespread Pennsylvaria 58,698 3,943 Yes, widespread Pennsylvaria 11,835 462 Yes, widespread North-Carolina & 1,835 394 Yes, widespread South Carolina & 1,835 362 Yes, widespread South Carolina & 1,835 362 Yes, widespread South Carolina & 1,641 273 Yes, widespread South Carolina & 6,675 75 Yes, widespread	_ <u></u>	-,		,	
New York IC 338,617 27,448 Yes, widespread North Carolina IC 15,816 597 Yes, widespread North Dakota IC 1,647 40 Yes, defined area(s) North Dakota IC 1,647 40 Yes, defined area(s) North Dakota IC 19 2 Undetermined Ohio IC 25,721 1,483 Yes, widespread Quegon IC 3,416 134 Yes, widespread Oregon IC 8,416 134 Yes, widespread Palau IC 0 0 N/A Pennsylvania IC 58,698 3,943 Yes, defined area(s) Puerto Rico IC 2,329 115 Undetermined Bhode Island IC 11,835 462 Yes, widespread South Carolina IC 8,030 362 Yes, widespread South Dakota IC 16,451 273 Yes, defined area(s) Itannessee IC 16,451 75 Yes, widespread Yesmont IC 929 53 Yes, widespread	○ <u>New Jersey</u>	141,560	9,702	Yes, widespread	
North Carolina C 15,816 597 Yes, widespread North Dakota C 1,647 40 Yes, defined area(s) Northern Marianas C 19 2 Undetermined Ohrie C 25,721 1,483 Yes, defined area(s) Oklahoma C 4,741 280 Yes, widespread Otegon C 3,416 134 Yes, widespread Palau C 0 0 NA Pennsylvania C 58,698 3,943 Yes, widespread Pennsylvania C 3,329 115 Undetermined Bhode Island C 11,835 462 Yes, widespread South Carolina C 8,030 362 Yes, defined area(s) South Dakota C 3,732 39 Yes, defined area(s) Tannessee C 16,451 273 Yes, widespread Yes, widespread 53 Yes, widespread Yes, widespread Yes, mort C 6,675 75 Yes, widespread Yes, infini Islands C 69 6 Yes, widespread	○ <u>New Mexico</u> [∠]	5,364	231	Yes, widespread	
North Dakota Ľ1,64740Yes, defined area(s)Northern Marianas Ľ192UndeterminedOhlo Ľ25,7211,483Yes, defined area(s)Oklahoma Ľ4,741280Yes, widespreadOregon Ľ3,416134Yes, widespreadPalau Ľ00N/APennsylvania Ľ58,6983,943Yes, defined area(s)Puerto Rico Ľ2,329115UndeterminedSouth Carolina Ľ8,030362Yes, widespreadSouth Carolina Ľ6,030362Yes, widespreadSouth Carolina Ľ6,67575Yes, defined area(s)Utat Ľ6,67575Yes, widespreadVarmont Ľ92953Yes, widespreadMirgini Islands Ľ6,911,512955Washington Ľ1,512975Yes, widespreadWashington Ľ1,40459Yes, widespreadWisconsin Ľ1,002421Yes, widespread	○ <u>New York</u> 忆	338,617	27,448	Yes, widespread	
Northern Marianas Č192UndeterminedOtho Č25,7211,483Yes, defined area(s)Otkahoma Č4,741280Yes, widespreadOregon Č3,416134Yes, widespreadPalau Č00N/APennsylvania Č58,6983,943Yes, defined area(s)Pueto Rico Č2,329115UndeterminedSouth Carolina Č8,030362Yes, widespreadSouth Carolina Č11,835462Yes, widespreadSouth Dakota Č3,73239Yes, defined area(s)Itanessee Č16,451273Yes, defined area(s)Utah Č6,67575Yes, widespreadVarmont Č92953Yes, widespreadVirgini Islands Č696Yes, widespreadVirgini L17,512975Yes, widespreadWest Virginia Č1,40459Yes, widespreadWisconsin Č10,902421Yes, widespread	○ North Carolina 忆	15,816	597	Yes, widespread	
Ohio L 25,721 1,483 Yes, defined area(s) Oklahoma L 4,741 280 Yes, widespread Oregon L 3,416 134 Yes, widespread Palau L 0 0 N/A Pennsylvania L 58,698 3,943 Yes, defined area(s) Puerto Rico L 2,329 115 Undetermined Bhode Island L 11,835 462 Yes, widespread South Dakota L 3,732 39 Yes, defined area(s) South Dakota L 3,732 39 Yes, defined area(s) Utah L 6,675 75 Yes, widespread Varmont L 929 53 Yes, widespread Virgini Islands L 69 6 Yes, widespread Virgini L 75 Yes, widespread Yes, widespread Virgini L 6,91 6,51 Yes, widespread Virgini L 6,92 53 Yes, widespread Virgini L 6,91 92 53 Yes, widespread Virginia L<	○ North Dakota	1,647	40	Yes, defined area(s)	
Oklahoma I²4,741280Yes, widespreadOregon I²3,416134Yes, widespreadPalau I²00N/APennsylvania I²58,6983,943Yes, defined area(s)Puerto Rico I²2,329115UndeterminedSouth Carolina I²8,030362Yes, widespreadSouth Carolina I²3,73239Yes, defined area(s)Tennessee I²16,451273Yes, defined area(s)Itak I²42,4031,158Yes, widespreadUtah I²6,67575Yes, widespreadYermont I²92953Yes, widespreadYirgini Islands I²77,512955Yes, widespreadYashington I²1,40459Yes, widespreadYes, Wisconsin I²1,0902421Yes, widespread	🔿 Northern Marianas 🗹	19	2	Undetermined	
Oregon I² 3,416 134 Yes, widespread Palau I² 0 0 N/A Pennsylvania I² 58,698 3,943 Yes, defined area(s) Puerto Rico I² 2,329 115 Undetermined Shode Island I² 11,835 462 Yes, widespread South Carolina I² 8,030 362 Yes, widespread South Dakota I² 3,732 39 Yes, defined area(s) Tennessee I² 16,451 273 Yes, defined area(s) Jtah I² 6,675 75 Yes, widespread Yermont I² 929 53 Yes, widespread Yingin Islands I² 27,813 955 Yes, widespread Yusshington I² 1,404 59 Yes, widespread Yusscnsin I² 1,092 421 Yes, widespread	Ohio 🗹	25,721	1,483	Yes, defined area(s)	
Palau COON/APennsylvania C58,6983,943Yes, defined area(s)Puerto Rico C2,329115UndeterminedRhode Island C11,835462Yes, widespreadSouth Carolina C8,030362Yes, widespreadSouth Dakota C3,73239Yes, defined area(s)Texnes C16,451273Yes, defined area(s)Utlah C6,67575Yes, widespreadVermont C92953Yes, widespreadVirgin Islands C696Yes, widespreadVirginia C17,512975Yes, widespreadWashington C1,40459Yes, widespreadVisconsin C10,902421Yes, widespread	◯ <u>Oklahoma</u> 🗹	4,741	280	Yes, widespread	
Pennsylvania Č58,6983,943Yes, defined area(s)Puerto Rico Č2,329115UndeterminedRhode Island Č11,835462Yes, widespreadSouth Carolina Č8,030362Yes, widespreadSouth Dakota Č3,73239Yes, defined area(s)Tennessee Č16,451273Yes, defined area(s)Texas Č42,4031,158Yes, widespreadUtah Č6,67575Yes, widespreadVermont Č92953Yes, widespreadVirgin Islands Č696Yes, widespreadVirginia Č17,512975Yes, widespreadWashington Č1,40459Yes, defined area(s)Wisconsin Č10,902421Yes, widespread	◯ <u>Oregon</u> 🗹	3,416	134	Yes, widespread	
Puerto Rico L2,329115UndeterminedRhode Island L11,835462Yes, widespreadSouth Carolina L8,030362Yes, widespreadSouth Dakota L3,73239Yes, defined area(s)Tennessee L16,451273Yes, defined area(s)Texas L42,4031,158Yes, widespreadUtah L6,67575Yes, widespreadVermont L92953Yes, widespreadVirgin Islands L696Yes, widespreadVirginia L17,512975Yes, widespreadWashington L1,40459Yes, widespreadWest Virginia L10,902421Yes, widespread	⊖ <u>Palau</u> 🗹	0	0	N/A	
Rhode Island L11,835462Yes, widespreadSouth Carolina L8,030362Yes, widespreadSouth Dakota L3,73239Yes, defined area(s)Tennessee L16,451273Yes, defined area(s)Texas L42,4031,158Yes, defined area(s)Utah L6,67575Yes, widespreadYermont L92953Yes, widespreadYirginia L27,813955Yes, widespreadWashington L1,7512975Yes, widespreadWest Virginia L1,0902421Yes, widespread	🔿 Pennsylvania 🗹	58,698	3,943	Yes, defined area(s)	
South Carolina C8,030362Yes, widespreadSouth Dakota C3,73239Yes, defined area(s)Tennessee C16,451273Yes, defined area(s)Texas C42,4031,158Yes, defined area(s)Utah C6,67575Yes, widespreadVermont C92953Yes, widespreadVirgina Islands C696Yes, widespreadVirginia C27,813955Yes, widespreadWashington C1,40459Yes, defined area(s)Wisconsin C10,902421Yes, widespread	O Puerto Rico	2,329	115	Undetermined	
South Dakota 23,73239Yes, defined area(s)Tennessee 216,451273Yes, defined area(s)Texas 242,4031,158Yes, defined area(s)Utah 26,67575Yes, widespreadYermont 292953Yes, widespreadYirgin Islands 2696Yes, defined area(s)Yirginia 217,512975Yes, widespreadWest Yirginia 21,40459Yes, widespreadWisconsin 210,902421Yes, widespread	○ <u>Rhode Island</u>	11,835	462	Yes, widespread	
Tennessee L'16,451273Yes, defined area(s)Texas L'42,4031,158Yes, defined area(s)Utah L'6,67575Yes, widespreadVermont L'92953Yes, widespreadVirgin Islands L'696Yes, widespreadYirginia L'27,813955Yes, widespreadWashington L'17,512975Yes, widespreadWest Virginia L'1,40459Yes, defined area(s)Wisconsin L'10,902421Yes, widespread	○ South Carolina I	8,030	362	Yes, widespread	
Texas C42,4031,158Yes, defined area(s)Utah C6,67575Yes, widespreadVermont C92953Yes, widespreadVirgin Islands C696Yes, defined area(s)Virginia C27,813955Yes, widespreadWashington C17,512975Yes, widespreadWest Virginia C1,40459Yes, defined area(s)Wisconsin C10,902421Yes, widespread	○ South Dakota	3,732	39	Yes, defined area(s)	
Utah L'6,67575Yes, widespreadVermont L'92953Yes, widespreadVirgin Islands L'696Yes, defined area(s)Virginia L'27,813955Yes, widespreadWashington L'17,512975Yes, widespreadWest Virginia L'1,40459Yes, defined area(s)Wisconsin L'10,902421Yes, widespread	◯ <u>Tennessee</u> 🗹	16,451	273	Yes, defined area(s)	
Vermont C92953Yes, widespreadVirgin Islands C696Yes, defined area(s)Virginia C27,813955Yes, widespreadVashington C17,512975Yes, widespreadWest Virginia C1,40459Yes, defined area(s)Wisconsin C10,902421Yes, widespread	◯ <u>Texas</u> 🗹	42,403	1,158	Yes, defined area(s)	
Virgin Islands I'696Yes, defined area(s)Virginia I'27,813955Yes, widespreadWashington I'17,512975Yes, widespreadWest Virginia I'1,40459Yes, defined area(s)Wisconsin I'10,902421Yes, widespread	◯ <u>Utah</u> 🗹	6,675	75	Yes, widespread	
Virginia L27,813955Yes, widespreadWashington L17,512975Yes, widespreadWest Virginia L1,40459Yes, defined area(s)Wisconsin L10,902421Yes, widespread	◯ <u>Vermont</u> 🗹	929	53	Yes, widespread	
Washington II17,512975Yes, widespreadWest Virginia II1,40459Yes, defined area(s)Wisconsin II10,902421Yes, widespread	○ <u>Virgin Islands</u>	69	6	Yes, defined area(s)	
West Virginia L 1,404 59 Yes, defined area(s) Wisconsin L 10,902 421 Yes, widespread	○ <u>Virginia</u> ^L	27,813	955	Yes, widespread	
Wisconsin ☑ 10,902 421 Yes, widespread	○ Washington [™]	17,512	975	Yes, widespread	
	⊖ <u>West Virginia</u> ⊠	1,404	59	Yes, defined area(s)	
Wyoming ☑ 688 7 Yes, defined area(s)	⊖ <u>Wisconsin</u> ∠	10,902	421	Yes, widespread	
	○ Wyoming ^I	688	7	Yes, defined area(s)	

Add U.S. Map to Your Website

Cases & Deaths by County

Select a state to view the number of cases and deaths by county. This data is courtesy of USAFacts.org 🗹

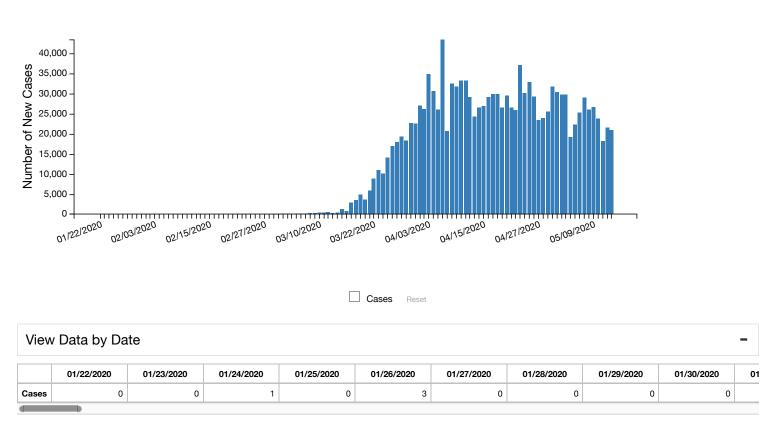
Select a State

View County Data

\$

New Cases by Day

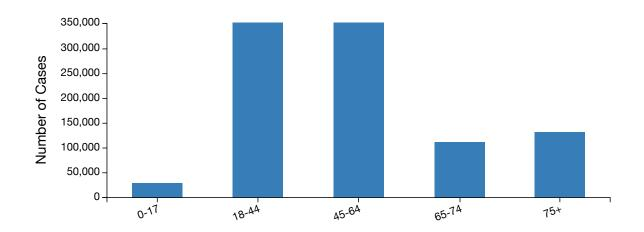
The following chart shows the number of new cases of COVID-19 reported by day in the U.S. since the beginning of the outbreak.



Scroll for additional info

Cases by Age

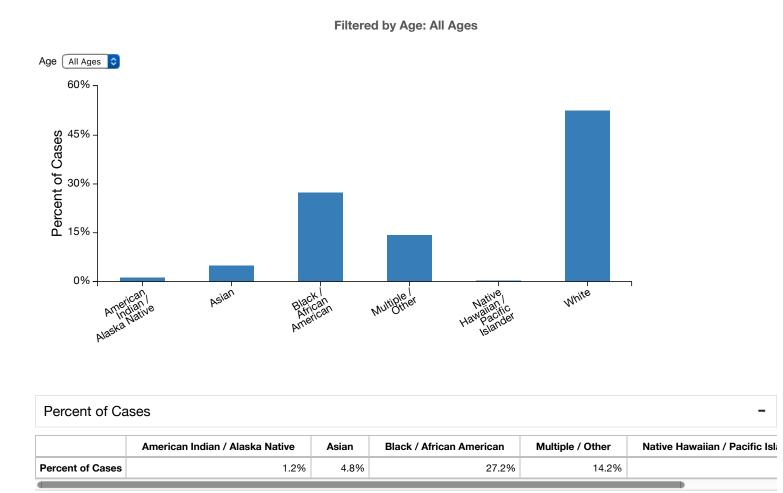
The following chart shows the age of people with COVID-19. Data were collected from 1,097,519 people, and age was available for 1,035,902 (94.4%) people.



Number of Cases					_
	0-17	18-44	45-64	65-74	75+
Number of Cases	29,362	396,286	367,436	111,648	131,170

Cases by Race & Age

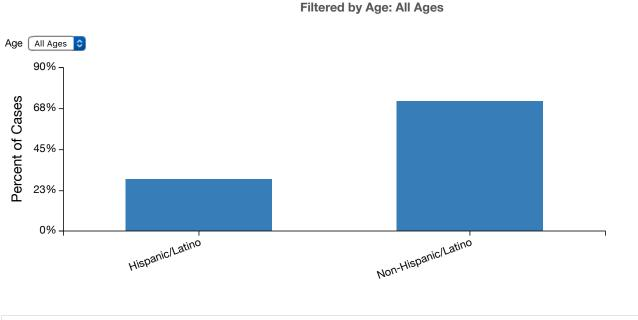
The following chart shows the race of people with COVID-19. Data were collected from 1,097,519 people, but race was only available for 520,745 (47.4%) people.



Scroll for additional info

Cases by Ethnicity & Age

The following chart shows the ethnicity of people with COVID-19. Data were collected from 1,097,519 people, but ethnicity was only available for 481,318 (43.9%) people.



Percent of Cases Hispanic/Latino Non-Hispanic/Latino Percent of Cases 28.4% 71.6%

Previous U.S. COVID-19 Case Data

CDC has moved the following information to the Previous U.S. COVID-19 Case Data

- When did people in the U.S. get sick from COVID-19,
- How did people in the U.S. get COVID-19, and
- Cases of COVID-19 from Wuhan, China and the Diamond Princess cruise.

About the Data

Updated Daily

This page is updated daily based on data confirmed at 4:00pm ET the day before.

Numbers reported on Saturdays and Sundays are preliminary and not yet confirmed by state and territorial health departments. These numbers may be modified when numbers are updated on Mondays.

Number of Jurisdictions

There are currently 55 U.S.-affiliated jurisdictions reporting cases of COVID-19. This includes 50 states, District of Columbia, Guam, the Northern Mariana Islands, Puerto Rico, and the U.S Virgin Islands.

Confirmed & Probable Cases

As of April 14, 2020, CDC case counts and death counts include both confirmed and probable cases and deaths. This change was made to reflect an interim COVID-19 position statement [2] [2] issued by the Council for State and Territorial Epidemiologists on April 5, 2020. The position statement included a case definition and made COVID-19 a nationally notifiable disease.

A confirmed case or death is defined by meeting confirmatory laboratory evidence for COVID-19.

A probable case or death is defined by one of the following:

- Meeting clinical criteria AND epidemiologic evidence with no confirmatory laboratory testing performed for COVID-19
- Meeting presumptive laboratory evidence AND either clinical criteria OR epidemiologic evidence
- Meeting vital records criteria with no confirmatory laboratory testing performed for COVID19

Community Transmission

State health departments report the level of community transmission (spread) of COVID-19 as one of the following:

- "Yes, widespread" defined as widespread community transmission across several geographical areas
- "Yes, defined area(s)" defined as distinct clusters of cases in a, or a few, defined geographical area(s)
- "Undetermined" defined as 1 or more cases but not classified as "Yes" to community transmission
- "N/A" defined as no cases

Case Notifications

Case notifications were received by CDC from U.S. public health jurisdictions and the National Notifiable Diseases Surveillance System (NNDSS).

Accuracy of Data

CDC does not know the exact number of COVID-19 illnesses, hospitalizations, and deaths for a variety of reasons. COVID-19 can cause mild illness, symptoms might not appear immediately, there are delays in reporting and testing, not everyone who is infected gets tested or seeks medical care, and there may be differences in how states and territories confirm numbers in their jurisdictions.

State and local public health departments are now testing and publicly reporting their cases. In the event of a discrepancy between CDC cases and cases reported by state and local public health officials, data reported by states should be considered the most up to date.

More Information

COVIDView – A Weekly Surveillance Summary of U.S. COVID-19 Activity
Previous U.S. COVID-19 Case Data
FAQ: COVID-19 Data and Surveillance
Testing in the U.S.
World Map
Health Departments

Page last reviewed: May 14, 2020 Content source: National Center for Immunization and Respiratory Diseases (NCIRD), Division of Viral Diseases