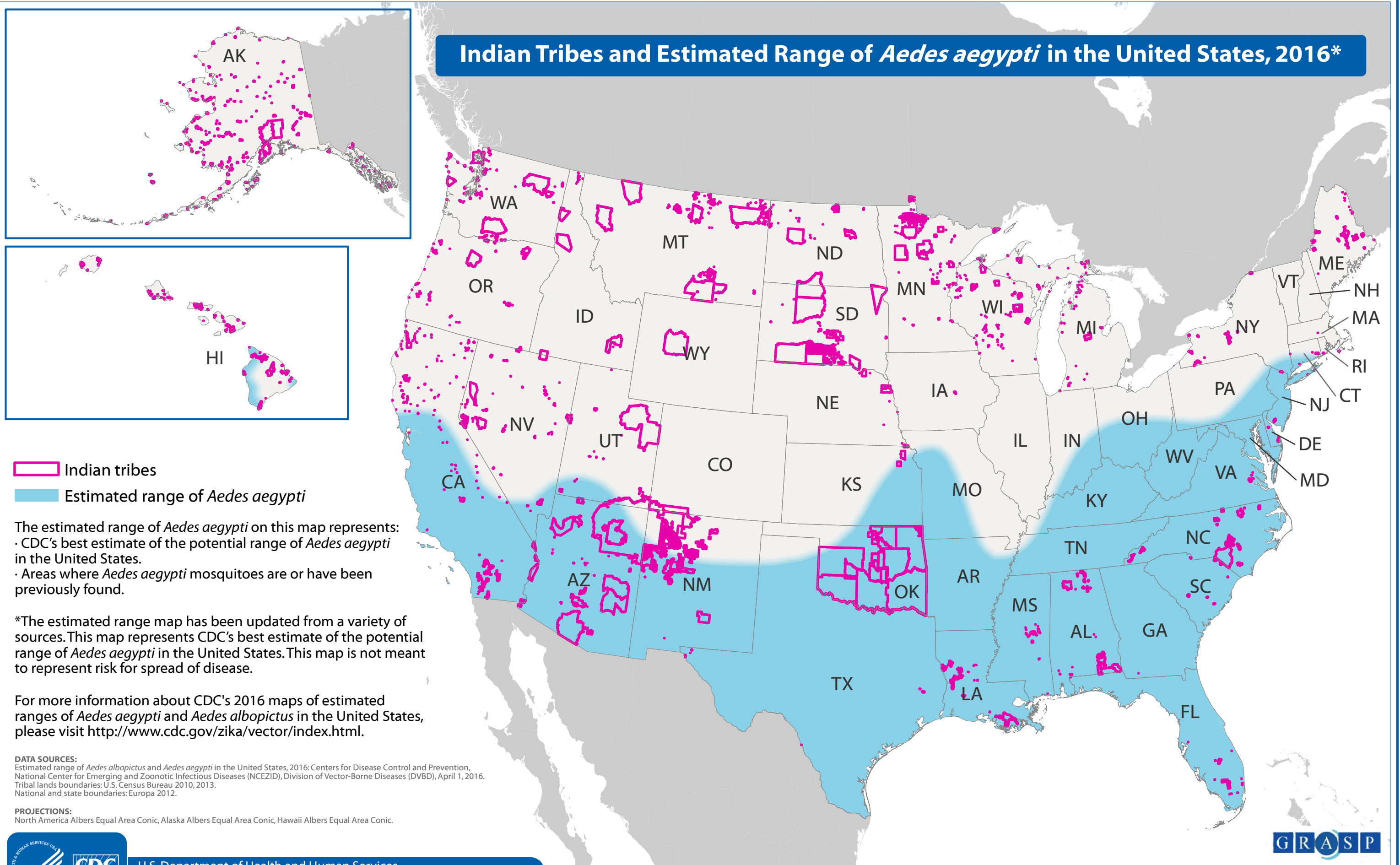
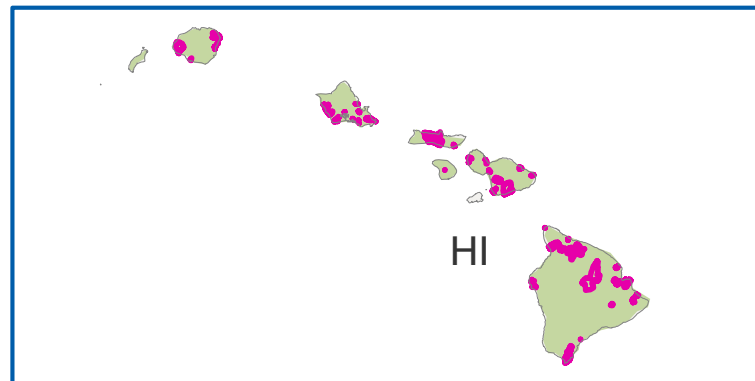
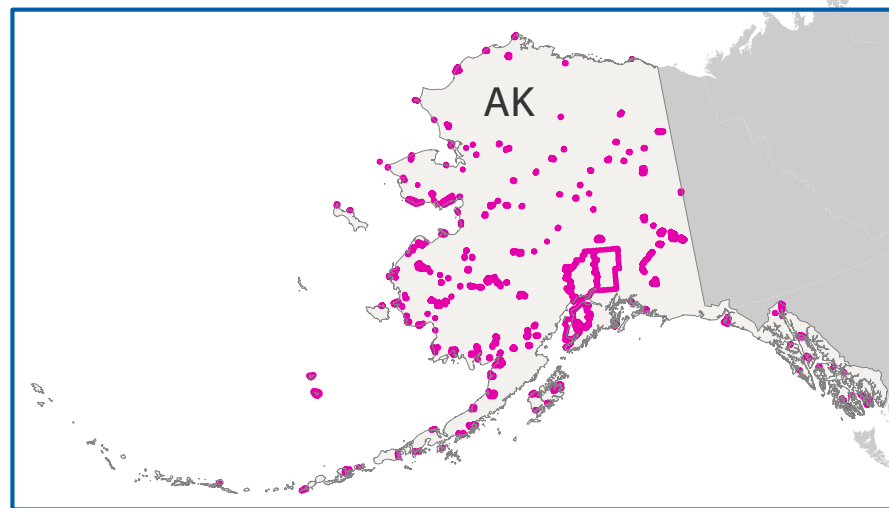


Indian Tribes and Estimated Range of *Aedes aegypti* in the United States, 2016*



Indian Tribes and Estimated Range of *Aedes albopictus* in the United States, 2016*



Indian tribes

Estimated range of *Aedes albopictus*

The estimated range of *Aedes albopictus* on this map represents:

- CDC's best estimate of the potential range of *Aedes albopictus* in the United States.
- Areas where *Aedes albopictus* mosquitoes are or have been previously found.

*The estimated range map has been updated from a variety of sources. This map represents CDC's best estimate of the potential range of *Aedes albopictus* in the United States. This map is not meant to represent risk for spread of disease.

For more information about CDC's 2016 maps of estimated ranges of *Aedes aegypti* and *Aedes albopictus* in the United States, please visit <http://www.cdc.gov/zika/vector/index.html>.

DATA SOURCES:
Estimated range of *Aedes albopictus* and *Aedes aegypti* in the United States, 2016: Centers for Disease Control and Prevention, National Center for Emerging and Zoonotic Infectious Diseases (NCEZID), Division of Vector-Borne Diseases (DVBD), April 1, 2016.
Tribal lands boundaries: U.S. Census Bureau 2010, 2013.
National and state boundaries: Europa 2012.

PROJECTIONS:
North America Albers Equal Area Conic, Alaska Albers Equal Area Conic, Hawaii Albers Equal Area Conic.



U.S. Department of Health and Human Services
Centers for Disease Control and Prevention



Geospatial Research, Analysis & Services Program
PRJ ID 04778